PUBLIC INFORMATION MEETING

Charles Road at Queen Anne Road



TRAFFIC VOLUMES

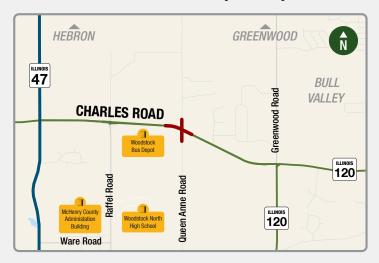
AM[PM] Design Hour Vehicle

ADT Average Daily Traffic

SPEED LIMIT 45

Study Location

The study is located at Charles Road and Queen Anne Road in McHenry County.



Meeting Purpose


To gather public input on the following topics:

WHAT ISSUES DO YOU HAVE AT THIS INTERSECTION?

WHAT SAFETY CONCERNS DO YOU EXPERIENCE AT THE INTERSECTION?

DO YOU EXPERIENCE DELAY AT THE INTERSECTION?

COMMENTS ON THE ALTERNATIVES



PUBLIC INFORMATION MEETING

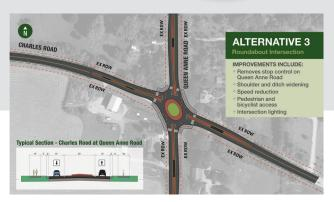
Charles Road at Queen Anne Road



Alternatives



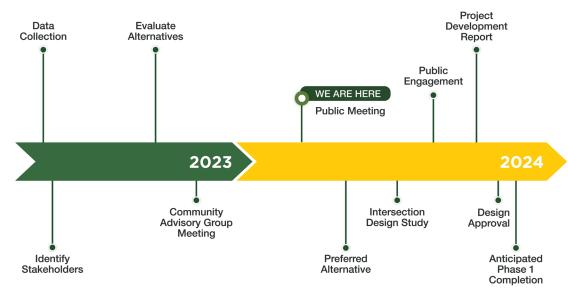




Alternatives Evaluation

ALTERNATIVE	1. EXISTING ALIGNMENT	2. NEW ALIGNMENT	3. ROUNDABOUT
SPEED REDUCTION	8	8	②
INTERSECTION SKEW & VISIBILITY	8	②	②
IMPROVED SHOULDERS	0	Ø	②
TURN MOVEMENT IMPROVEMENTS	0	Ø	•
PEDESTRIAN ACCESS	8	8	②
INTERSECTION OPERATION			
WETLAND IMPACTS	None	None	None
PARCELS IMPACTED	4	6	4
ESTIMATED COST (\$M)	\$2.6	\$3.6	\$3.0

Phase I Process



PROVIDE COMMENTS BY APRIL 23



Please contact Rebecca Brazas, Project Manager, 815.482.1051 (rjbrazas@mchenrycountyil.gov) with any questions or mail comments to McHenry County Division of Transportation 16111 Nelson Road, Woodstock, IL 60098.

